



## Cancer Alley - Louisiana - USA

by Les Stone

In Louisiana, along the once pristine Mississippi River, stretching 80 miles from New Orleans to Baton Rouge lay one of the most polluted areas of the United States. Because of the dense cluster of oil refineries, petrochemical plants and other chemical industries the area is known as Cancer Alley. Designated as an enterprise zone, loose oversight has enabled industry to release into the environment extremely toxic levels of dioxin and other highly toxic chemicals. Among the worst are the facilities that manufacture Polyvinyl Chloride or PVC plastic. Recent studies found that some communities had dioxin levels in their blood three times higher than the national average. Dioxin is a known cause of cancer and other illnesses. There are more plastic plants, oil refineries and other chemical plants in this small area than anywhere else in the United States.

The entire population of this region has been exposed to thousands of toxic chemicals and very little - if anything-is being done to clean up the mess. Over 23 million pounds of toxins were released over the town of Convent alone. The population of the town of Ella was reduced by two-thirds due to deaths related to vinyl chloride and arsenic poisoning. Cancer, skin rashes, and respiratory problems among children is of great concern. One has only to glance at the obituary section of any local paper to notice the amount of deaths from cancer or go to any local cemetery to see the amount of infant mortality. Children go to school with respirators and whole communities live under the direct shadow of these facilities.






There are several communities that have been wiped off the map. They no longer exist. They were so polluted that the companies bought the towns and bulldozed them. In Morrisonville, for example, the only thing left is a public cemetery adjacent to the Taft oil refinery and Nuclear power plant.












Most of the people who live in this region are African American. Many are the poor descendents of plantations living in unincorporated towns with no political say in what goes on in their communities. Residents say they are targeted to recieve these industries because racism. Reports by a host of environmental justice groups supported these claims and in 1993 President Clinton signed an executive order directing federal agencies to examine policies for disproportionate impact on people of color.














For many of the residents, the value of their homes has plummeted. Many will never find a buyer.













The environment group, Greenpeace, has labeled the state of Louisiana a polluter's paradise. Cancer Alley has been given the designation: Global Toxic Hotspot.

## VISION PROJECT Inc.

&

## **GREENPEACE**

Vision Project is an organization dedicated to the development of documentary photography and educational programming related to still photography.

The goal of Vision Project is to produce documentary material and educational programs that encourage understanding and awareness about a broad variety of social issues. This information and programming are made available to the general public with a particular focus on members of the younger generation.

Vision Project seeks to reinforce the social, cultural and historical contribution that visual documentary work contributes to society. To reach these goals, we have assembled a group of talented professionals with extensive expertise in photography, web technology, journalism, design, and education.

For further information contact:

Richard Falco
Vision Project Inc.
P. O. box 230
North Salem, NY 10560
USA
www.visionproject.org
rfalco@visionproject.org
(914) 277-8850